Eloro Resources Ltd. Management's Discussion and Analysis

This Management's Discussion and Analysis ("MD&A") provides discussion and analysis of the financial condition and results of operations of Eloro Resources Ltd. (the "Company") for the 9 months ended December 31, 2021 and should be read in conjunction with the unaudited interim consolidated financial statements and the accompanying notes.

The MD&A is the responsibility of management and is dated as of March 1, 2022.

All dollar amounts in the MD&A are stated in Canadian dollars unless otherwise indicated.

Additional information relating to the Company is available on SEDAR at <u>www.sedar.com</u> and the Company's website at. www.elororesources.com.

Forward-Looking Statements

This MD&A may contain, without limitation, statements concerning possible or assumed future operations, performance or results preceded by, followed by or that include words such as "believes", "expects", "potential", "anticipates", "estimates", "intends", "plans" and words of similar connotation, which would constitute forward-looking statements. Forward-looking statements are not guarantees. The reader should not place undue reliance on forward-looking statements and information because they involve risks and uncertainties that may cause actual operations, performance or results to be materially different from those indicated in these forward-looking statements. The Company is under no obligation to update any forward-looking statements contained herein should material facts change due to new information, future events or other factors. These cautionary statements expressly qualify all forward-looking statements in this MD&A.

See page 14 for Material assumptions and risk factors for forward-looking statements.

The Company

The Company is a Canadian-based exploration and development company with a silver-tin polymetallic property in Bolivia, a gold-silver property in Peru and base metal properties and royalties in the province of Quebec.

The Company is a reporting issuer in Ontario, Alberta and British Columbia and its common shares are listed for trading on Tier 2 of the TSX Venture Exchange ("TSXV") under the symbol ELO, on the OTCQX under the symbol ELRRF, and on the Frankfurt Stock Exchange under the symbol WKN 909833.

Overall Performance

Iska Iska option payment

As at December 31, 2021, the Company had made installment payments aggregating US\$3,000,000, including a US\$2,700,000 payment made on October 1, 2021, towards the US\$10,000,000 option payment required to acquire a 99% interest in Iska Iska (see Iska Iska section below).

Status of use of proceeds for January 2021 and March 2021 bought deal financings

The Company completed the program outlined in the January 2021 Prospectus in line with the estimated costs:

		Estimated cost	
	Metres	(in 000's)	Status
lska Iska Technical Report		, , , , , , , , , , , , , , , , , , ,	
Phase I		52	Completed
Phase II			Completed
Diamond drilling	3,500	875	Completed
Field costs		165	Completed
Exploration personnel		150	Completed
Miscellaneous		110	Completed
lska lska			
Geophysics (ground magnetics)		60	Completed
Diamond drilling			·
Santa Barbara/Huayra Kasa	6,000	1,920	Completed
Central Breccia	4,000	1,280	Completed
	13,500	4,612	· · ·

The status of the use of proceeds outlined in the March 2021 Prospectus is as follows:

		Estimated cost	Expected	
Drilling	Metres	(in 000's)	completion	Status
Santa Barbara	6,000	1,950	July 2021	Completed
Central Breccia	15,000	4,875	September 2021	In progress
Porco (South)	16,000	5,200	November 2021	In progress
Huayra Kasa	2,000	650	December 2021	
Other targets	3,000	975	March 2022	To be reallocated (note)
Pache	3,000	975	March 2022	
	45,000	14,675		
Other Infrastructure improvements Geophysics		754 325	April 2022 January 2022	Ongoing Down hole IP survey in progress; CSAMT planned
Resource estimate, metallurgical studies, mineralogical studies		468	April 2022	Metallurgical and mineralogical studies in progress
Other		473	March 2022	In progress
Payment of US\$2,500,000 pursuant to an option to acquire a 99% interest in Iska Iska for US\$10,000,000		3,250	September 2021 (rescheduled from June 2021)	Paid US\$2,700,000 on October 1, 2021
		5,270		
7-4-1		40.005		

Total 19,895 Note: The meterage originally allocated for Huayra Kasa/Other Targets and Pache will be reallocated for resource definition at Santa Barbara Breccia Pipe as the mineralized zone has been expanded significantly since the March 2021 Prospectus.

Of the planned 45,000 metres of drilling, the Company has completed approximately 40,000 metres of drilling.

Grant of restricted share units

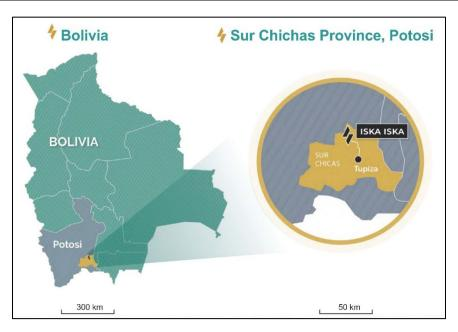
On January 19, 2022, the Company granted 2,350,000 restricted share units to officers and consultants which cannot be settled until December 31, 2025 and are subject to performance related milestones at Iska Iska.

Iska Iska

On January 6, 2020, the Company signed a Definitive Agreement, whereby its Bolivian subsidiary, Minera Tupiza was granted an option to acquire a 99% interest in Iska Iska, a silver-tin polymetallic property consisting of one mineral concession totaling 900 hectares ("ha") located in southern Bolivia. In order to acquire its interest in Iska Iska, the Company will conduct an exploration and development program in the 4 years ended January 6, 2024 and issue common shares and make an option payment, as follows:

	Common shares		Option payment	
	Number	\$	US\$	
February 5, 2020 (issued)	250,000	100,000	-	
January 6, 2022 (issued)	250,000	_	_	
January 6, 2024 (US\$3,000,000 paid)	_	_	10,000,000	
	500,000	100,000	10,000,000	

Iska Iska is located in the Sud Chichas Province of the Department of Potosi, southern Bolivia, approximately 48 kilometres ("km") north of Tupiza city. The project is road accessible and royalty-free, wholly-controlled by the title holder, Empresa Minera Villegas S.R.L. and can be classified as a silver-tin polymetallic-(silver (Ag), zinc (Zn), lead (Pb), gold (Au), copper (Cu), bismuth (Bi), tin (Sn), indium-(In)) porphyry-epithermal complex, which is an important mineral deposit type in the prolific South Mineral Belt of Bolivia. Iska Iska is within the Porvenir Concession, which is comprised of 36 cuadrículas (current mining measure unit which is used in Bolivia and which is an inverted pyramid with the inferior vertex pointing to the earth's core, with an exterior perimeter equal to 25 ha) totalling 900 ha.



Iska Iska is in the southwest part of the Eastern Cordillera geological province of Bolivia, which is endowed with several major/world class polymetallic mines and mineral deposits including Chorolque, Silver Sand, San Bartolome, Pulacayo, San Cristobal, San Vicente, Tasna, Choroma and Siete Suyos.

A National Instrument 43-101 ("NI 43-101") Technical Report on Iska Iska was completed by Micon International Limited ("Micon") on April 27, 2020, and is available on the Company's website and under its filings on SEDAR. Following the completion of the NI 43-101 Technical Report, the next phase in the development is geared towards the preparation of a maiden NI 43-101 compliant mineral resource estimate. To ensure that the highest level of technical and commercial standards is upheld, the Company has retained Micon as Independent Engineer to review, on an on-going basis, all its exploration activities and data collection methods. Micon is also supervising the metallurgical test-work in progress.

The Company began underground diamond drilling from the Huayra Kasa underground workings at Iska Iska on September 13, 2020. On November 18, 2020, the Company announced the discovery of a significant breccia pipe with extensive silver polymetallic mineralization just east of the Huayra Kasa underground workings and a high-grade gold-bismuth zone in the underground workings. On November 24, 2020, the Company announced the discovery of the Santa Barbara Breccia Pipe ("SBBP") approximately 150m southwest of the Huayra Kasa underground workings.

Subsequently, on January 26, 2021, the Company announced significant results from the first drilling at the SBBP including the discovery hole DHK-15 which returned 129.60 g Ag eq/t over 257.5m (29.53g Ag/t, 0.078g Au/t, 1.45%Zn, 0.59%Pb, 0.080%Cu, 0.056%Sn, 0.0022%In and 0.0064% Bi from 0.0m to 257.5m. Subsequent drilling has confirmed significant values of Ag-Sn polymetallic mineralization in the SBBP and the adjacent Central Breccia Pipe ("CBP"). A substantive mineralized envelope which is open along strike and down-dip extends around both major breccia pipes. Continuous channel sampling of the Santa Barbara Adit located to the east of SBBP returned 442 g Ag eq/t (164.96 g Ag/t, 0.46%Sn, 3.46% Pb and 0.14% Cu) over 166m including 1,092 g Ag eq/t (446 g Ag/t, 9.03% Pb and 1.16% Sn) over 56.19m. The west end of the adit intersects the end of the SBBP.

Since the discovery hole on the SBBP, the Company has released a number of significant drill results on this target, including:

- 122.66 grams g Ag eq/t (35.05 g Ag/t, 0.72% Zn, 0.61% Pb, 0.11% Sn and 0.06 g Au/t) over 123.61m including 205.74 g Ag eq/t (92.30 g Ag/t, 0.57% Zn, 0.85% Pb, 0.18% Sn and 0.07 g Au/t) over 32.32m (DSB-07),
- 105.41 g Ag eq/t (8.55 g Ag/t, 1.01% Zn, 0.48% Pb, 0.06% Sn and 0.38 g Au/t) over 173.58m including 199.77 g Ag eq/t (21.90 g Ag/t, 1.18% Zn, 0.93% Pb 0.12% Sn and 0.94 g Au/t) over 39.08m (DSB-07)
- 69.89 g Ag eq/t over 252.89m from 355.12 to 608.02m including several higher-grade sections of 196.60 g Ag eq/t including 131.13 g Ag/t over 14.52m, 134.62 g Ag eq/t including 93.25 g Ag/t over 21.08m and 145.35 g Ag eq/t including 2.38% Zn over 10.11m (DSB-08).

- 114.96 Ag eq/t including 0.325% Sn over 56.2m including a higher-grade section of 187.98 g Ag eq/t including 0.535% Sn over 28.86m; 80.71 g Ag eq/t including 0.213% Sn over 74.39m and 118.69 g Ag eq/t over 10.77m (DSB-10).
- 129.65 g Ag eq/t (18.38 g Ag/t, 2.14% Zn, 0.67%Pb, and 0.047% Sn) over 300.75m from 65.14m to 365.91m, including higher grade intervals of 215.54 g Ag eq/t over 72.76m, 163.35 g Ag eq/t over 31.83m and 224.48 g Ag eq/t over 19.39m. 82% of this 446.5m long hole contained reportable intervals (DHK-18).
- 234.19 g Ag eq/t (70.58 g Ag/t, 2.31% Zn, 2.74% Pb and 0.042% Sn) over 53.2m including a higher-grade portion of 931.73 g Ag eq/t (367.29 g Ag/t, 5.64% Zn, 13.67% Pb and 0.10% Sn) over 9.26m (DHK-20).
- 108.24 g Ag eq/t (3.14g Ag/t, 0.24 g Au/t, 2.03% Zn and 0.58% Pb) over 48.2m including a higher-grade interval grading 180.76 g Ag eq/t (4.46 g Ag/t, 0.35 g Au/t, 3.57% Zn and 1.05% Pb) over 15.02m (DHK-19). 160.22 g Ag eq/t (36.53 g Ag/t, 1.63% Zn, 1.20% Pb and 0.10% Sn) over 194.14m (DHK-21) including higher grade portions of:
 - 250.50 g Ag eq/t (51.31 g Ag/t, 3.35% Zn, 1.78% Pb and 0.10% Sn) over 18.24m.
 - 257.40 g Ag eq/t (75.83 g Ag/t, 2.29% Zn, 2.40% Pb and 0.12% Sn) over 16.33m.
 - 350.91 g Ag eq/t (112.57 g Ag/t, 1.41% Zn, 3.08% Pb and 0.33% Sn) over 30.06m.
 - 64% of this 512.9m long hole contains reportable intersections
- 94.68 g Ag eq/t (3.87 g Ag/t, 0.067 g Au/t, 1.63% Zn, 0.43% Pb and 0.05% Sn) over 169.93m including a highergrade zone that graded 158.64 g Ag eq/t (9.35g Ag/t, 0.016 g Au/t, 3.43% Zn, 0.71% Pb and 0.03%Sn) over 29.84m (DHK-22).
- 100g Ag eq/t (including 38.71 g Ag/t, 0.88%Zn and 0.51%Pb) over 188.5 m from 58.67m to 247.13m including a higher-grade portion of 154 g Ag eq/t (including 75.51 g Ag/t, 0.96% Zn, 0.65% Pb and 0.16%Cu) over 65.8m (DHK-23)

On May 4, 2021, the Company released results from the first drill hole on the CBP. Hole DCN-01 intersected multiple mineralized intercepts including 196.09 g Ag eq/t (150.25 g Ag/t, 0.10% Sn and 0.05 g Au/t) over 56.2m and containing 342.98 g Ag eq/t (274.0 g Ag/t, 0.16% Sn and 0.16 g Au/t) over 27.53m.

Hole DCN-04 drilled at -80 degrees to the north from the northern radial platform of the CBP, intersected seventeen (17) mineralized intersections, principally Sn-Ag-bearing, over its 851.4m length. Best results include: 71.54 g Ag eq/t (32.58 g Ag/t and 0.10% Sn) over 97.10m from 134.40 to 231.5m; 101.52 g Ag eq/t (28.74 g Ag/t and 0.19% Sn) over 62.01m; 70.42 g Ag eq/t (28.74 g Ag/t and 0.16% Sn) over 22.59m; and 236.96 g Ag eq/t (92.21 g Ag/t and 0.25% Sn) over 17.45m. Hole DCS-02 was drilled southeast at -60 degrees from the south radial platform of the CBP. This hole, which was drilled to 800.5m, intersected nine (9) reportable Ag-Zn-Pb-Sn mineralized intervals. Best results include 79.53 g Ag eq/t (including 0.21% Sn) over 19.42m, 101.01 g Ag eq/t (32.76 g Ag/t, 0.76% Zn, 0.75% Pb) over 10.47 and 130.95g Ag eq/t (34.14 g Ag/t, 0.10 g Au/t, 1.35% Zn and 0.56 % Pb over 7.40m.

A detailed ground magnetic survey of the Iska Iska property, reported on June 6, 2021, confirmed the extent of the Iska Iska Caldera as determined from geological mapping and satellite interpretation, including Aster data. The SBBP and CBP, both of which have been confirmed by drill-testing, are marked by prominent low anomalies reflecting strong alteration. The magnetic data suggests that the Central and Porco Breccia Pipes likely merge at depth. In addition, there is a prominent area of low intensity magnetics northwest of the SBBP which was reported on in this press release.

Geological mapping and satellite interpretation identified a third major breccia pipe target, Porco (South), that is located southeast of the CBP in the southern part of the Iska Iska caldera complex. The Porco (South) Breccia Pipe target has a similar magnetic signature to the Santa Barbara and Central Breccia Pipes, further confirming the likelihood of it being a major breccia pipe. On November 17, 2021, Eloro released results from the first Porco drill hole on the edge of a major magnetic susceptibility anomaly, which returned sixteen separate zones of sulphide veins including 110.30 g Ag eq/t over 3.0m and 67.08 g Ag eq/t over 6.0m. Additionally, channel sampling in the Porco adit returned 521.33 g Ag eq/t (including 117.10 g Ag/t, 1.44 g Au/t, 0.54% Cu and 0.66% Sn) over a 103m strike length with an average channel width of 1.8m. The Company believes mineralization at the Porco adit is sourced from a large underlying porphyry system as evidenced by modelling of recently acquired magnetic susceptibility data.

Hole DCP-01 drilled due west at -65 degrees from the Porco radial platform intersected sixteen (16) separate zones of quartz-tourmaline veins in granodioritic intrusive breccia with best results of 110.30 g Ag eq/t over 3.0m, 67.08 g Ag eq/t over 6.0m including 168.25 g Ag eq/t (25.0 g Ag/t, 1.31% Zn, 0.32% Pb and 0.25% Sn) over 1.54m, 131.16 g Ag eq/t (18 g Ag/t, 0.54% Cu and 0.31% Bi) and 80.66 g Ag eq/t over 3.0m (0.23% Sn).

Based on a 3D view of a magnetic inverse model, Hole DPC-01 clipped the edge of a very strong and extensive magnetic susceptibility anomaly below and to the northwest of the Porco Breccia Pipe. The strongest part of the anomalous section along drill hole DPC-01 is located just to the northwest of this hole in the very prospective gap area between the Central Breccia Pipe and the PBP. Further drilling is planned to test this target once definition drilling at Santa Barbara is completed.

On January 18, 2022, the Company announced the restart of diamond drilling at Iska Iska and provided an update on the project, Highlights of work in progress were as follows:

- Definition drilling has been substantially completed over the Santa Barbara target zone which extends for over a strike length of approximately 1,400m, across a width of 500m and to a depth of 600+m. All drill holes in the Northwest Extension intersected significant mineralization confirming that the Santa Barbara mineralization extends across the full 1,400m long resource definition target zone. The mineralized system remains open along strike to the northwest and southeast as well as to the southwest.
- The Iska Iska caldera complex, which has both a main caldera and two nested secondary calderas, extends along strike in a northwest-southeast direction for at least 2.5km, a width of at least 2km and likely extends to a depth of more than 1km.
- Going forward exploration drilling will be focused on testing the major targets in the Porco and Mina 2 areas along
 with the potential for a tin porphyry at depth. The Company is working closely with Micon to facilitate the NI 43-101
 mineral resource estimation process is targeted for completion in Q2 2022.

In addition, in the same release, the Company also reported that two diamond drill holes, METSBUG-01 and METSBUG-02 were drilled to provide larger samples of drill core for metallurgical testing. Hole MESTSBUG-01 was directed to intersect the mineralized breccia of the SBBP near the centre of discovery hole DHK-15 which intersected 129.6 g Ag eq/t over 257.5m (see press release January 26, 2021). The second metallurgical hole, METSBUG-02, intersected the centre of hole DHK-18 in the mineralized envelope east of the SBBP. Hole DHK-18 returned 129.65 g Ag eq/t over 300.75m (see press release July 28, 2021).

A program of preliminary metallurgical testwork has been completed by the Mineral Concentration Laboratory of the National Faculty of Engineering of the Technical University of Oruro (UTO). The testwork used eight (8) composite samples assembled from early-stage resource definition drilling. These samples were selected to represent oxide and sulphide mineralization from the Huayra Kasa Mine ("HKM") area, the SBBP and the CBP targets. Four of the samples were from HKM, three from SBBP and one from CBP. These early-stage drilling samples from these mineralized areas contained relatively low amounts of tin and therefore the conceptual testwork program was focussed on other valuable components particularly silver, zinc and lead.

Richard Gowan, P.Eng., Principal Metallurgist for Micon, reviewed the preliminary open circuit flotation test results and considers that lead recovery of around 80% to 85% into a saleable lead concentrate could be expected once the flotation conditions were optimized. The projected zinc recovery to a final saleable zinc concentrate is around 80% to 90%. The lead concentrate would also contain considerable valuable silver and potentially payable amounts of gold, while the zinc concentrate would also contain payable amounts of silver and potentially valuable cadmium and indium. Total silver recoveries into the combined lead and silver rougher concentrates were around 73%, but with optimization Micon believes that the total flotation silver recovery can be increased up to 80%. Note that the projected recoveries based on the preliminary test data require confirmation from additional metallurgical testing hence should not be relied upon.

The next phase of metallurgical testwork will be undertaken by Blue Coast Research Ltd. ("Blue Coast") based in Parksville, BC and will optimize the flotation flowsheet to maximize lead, zinc, silver and gold into saleable concentrates and develop an appropriate flow sheet for the recovery of tin. Recovery of other more minor valuable metals including bismuth, indium and cadmium will also be considered. Blue Coast has world-class metallurgical testing, analytical services, flowsheet development, consulting and operational support. Their excellent team has been augmented with the addition of Mr. Mike Hallewell, C.Eng. a senior independent mineral processing consultant based in Cornwall, England, who has extensive specialist knowledge in the recovery of tin at mining operations and exploration projects worldwide.

The Company, in consultation with Micon and Blue Coast, has selected four representative metallurgical samples from existing drill core in addition to the two new metallurgical holes, as follows: 1) Mineralized breccia in discovery drill hole DHK-15; 2) Mineralized dacitic envelope from hole DHK-15; 3) mineralized dacitic envelope from hole DHK-18 and 4) Snrich zone in hole DSB-06. Approximately 60m of core from each drill hole has been quarter cored. These samples, in addition to approximately 60m from the two metallurgical holes noted above (three-quarter core), have been shipped to Blue Coast with the testing now in progress.

The Bore Hole IP program at Iska Iska, carried out from August 2021 to December 2021, has progressed well with sixtytwo (62) separate cross-hole surveys completed using many of the drill holes in the north-northeast part of the property. This program, which is being directed by the Company's Chief Geophysicist, Dr. Chris Hale, P.Geo., initially focused on the mineralization of the SBBP. A further nineteen (19) cross-hole surveys have also been completed to outline the PBP mineralization. In addition, forty (40) profiles have been obtained from twenty-one individual SBBP and PBP drill holes. Two types of surveys have been carried out with two distinct objectives. Pole Dipole surveys are used to profile the resistivity and chargeability of each drill hole, and Cross-Hole surveys test the continuity of mineralization between the drill holes.

In pole-dipole surveys current is injected into each hole being surveyed; one dipole length deeper than the lowest potential dipole. The current point changes throughout the survey as the entire array is lowered or raised in the drill hole. For cross-hole surveys, current is injected at fixed points in several other drill holes around each candidate hole so that the sensitivity of the survey can be concentrated in the various volumes enclosed between different pairs of drill holes.

Synchrotron mineral cluster analysis was performed on 84 drill core samples by Dr. Lisa Van Loon of LisaCan Analytical Solutions and Dr. Neil Banerjee, P.Geo. of Western University, Department of Earth Science. These samples were selected to be representative of higher-grade areas of major and important minor metals including Ag, Sn, Zn, Pb, Au, Bi, In, Cu and Cd. This work builds on previous analytical work done on the underground channel samples from the due diligence program at Huayra Kasa (see press release June 25, 2020). The synchrotron is a type of circular particle accelerator that is an extremely powerful source of broad-spectrum electromagnetic radiation (e.g., visible light, infrared, UV, & X-rays), approximately 10 billion times brighter than the sun that provides a rapid, high-resolution analytical technique for mineral exploration.

Four (4) mineralogical domains were identified. These domains all have the same or very similar mineralogy. These mineralogical patterns are the result of the time-integrated effects of geological processes with the domains representing every event that has happened to these rocks since they were originally formed, including mineralization. Domain 2 is the largest and includes 60 samples while Domain 1 includes 17 samples, Domain 3 includes 6 samples, and Domain 4 consists of 1 sample. Within the 4 domains, Au-, Cd-, Cu-, Pb-, Sn, and Zn-dominant sub-domains are identified. The sub-domains are interpreted using the available geochemistry data to determine the predominant elements of interest within each sub-domain. These sub-domains can be used in a predictive way to better understand the spatial distribution of these elements of interest.

The Company has contracted Enersoft Inc. to provide a GeologicAI Scanning Unit on site in Tupiza to enable systematic scanning of diamond drill core. The GeologicAI unit has multiple scanners including XRF, Spectroscopy, 50xMicroscopic images and Laser Profilometer. The scanner, which is in a compact self-contained trailer, will provide real time processing of diamond drill core on-site. It will allow generation of mineral maps including distribution of sulphides of the polymetallic mineralization. Data from the synchrotron study will be used to help calibrate the AI to maximize its efficiency in generating these mineral maps which will be very helpful in defining metal and mineral zonation. The scanner is currently en route by boat to Bolivia and it is hoped that it will be on-site and fully operational by the end of March.

The following studies are being carried out by the environmental staff of Minera Tupiza SRL and environmental consultants at Iska Iska:

- Collection of existing environmental documentation on the Porvenir concession, where the Iska Iska project is under exploration, including the review of environmental legal documents.
- Environmental inspection and evaluation of the Porvenir concession.
- Implementation of warning and information signs.
- Preparation of detailed environmental studies required by the Bolivian environmental authority.
- Regular monitoring of soil, noise, air and water in accordance with current environmental regulations, in all the exploration work.
- Control of solid and liquid waste in exploration work.
- Construction of sedimentation and infiltration pits for the final disposal of sludge from the cutting of samples.
- Construction and implementation of sanitation stations.
- Evaluation of all existing underground workings on the property including Huayra Kasa, Santa Barbara, Porco and Mina 2 area.
- Preparation of a baseline environmental study for Iska Iska.
- Environmental Social Governance ("ESG") Program

The Company has a very active program led by ESG Manager Ana Moran, Attorney at Law and Dr. Osvaldo Arce, P.Geo. Major ESG initiatives completed in 2021 include: community support for COVID-19 in Tupiza and surrounding communities, the building of 110 sanitation stations in homes in the communities of Almona and La Torre, which are the closest communities to the Iska Iska property, 5km east and 5km southeast, respectively, working with the Women's Association of Almona and La Torre to support training courses in baking and embroidery as well as other social activities, and support for school programs including providing classroom materials, snacks during breaks and support for teachers.

Additional ESG activities planned for 2022 include: i) continued implementation of courses, workshops, classes, materials, and other requirements of social projects focused on women, children, and youth groups in Almona, La Torre and additional surrounding communities, ii) construction of an additional 134 sanitation stations in the communities of Almona, La Torre and other surrounding communities, iii) delivery of equipment for community medical centers, iv) improving educational services of the community schools by delivering computer equipment, and v) support for local community strengthening and development, through specialized services in consultation with the communities.

On February 1, 2022, the Company announced further drill results from Iska Iska. Underground holes DSBU-01, drilled due east at -10 degrees and DSBU-02, drilled due west at -20 degrees both intersected significant mineralization. Hole DSBU-01 returned 239.72 g Ag eq/t (39.58 g Ag/t, 1.04 %Pb, 0.26 %Cu and 0.20 %Sn) over 82.74m from 0.00 to 82.74m, including a higher-grade section of 318.15 g Ag eq/t (53.58 g Ag/t, 1.43 % Pb, 0.32 %Cu and 0.27 %Sn) over 51.09m. Hole DSBU-02 returned 134.47 g Ag eq/t (10.79 g Ag/t, and 0.15 %Sn) over 115.44m from 1.50 to 116.94m, including a higher-grade section of 160.87 g Ag eq/t (9.65 g Ag/t, 0.21% Cu, and 0.17 %Sn) over 37.55m from 25.50 to 63.05m. Hole DSBU-02 also had additional intersections of 145.12 g Ag eq/t over 17.53m from 165.00 to 182.53m and 395.12 g Ag eq/t over 18.0m from 300.20 to 318.20. The promising results from these holes across a well mineralized width of 200+m opens significant possibilities in the southern extension of the Santa Barbara target area where additional drilling is now planned.

Additionally, DCN-06 and DCN-07, which completed the first pass drilling on the northern radial drilling platform testing the Central Breccia Pipe, returned 14 and 21 reportable mineralized intervals, respectively, with the best results as follows: i)104.05 g Ag eq/t (24.76 g Ag/t and 0.13% Sn) over 39.03m from 150.30m to 189.33m and 226.19 g Ag eq/t (117.03 g Ag/t, 0.40 g Au/t and 0.11% Sn) over 4.47m from 539.40m to 543.78m in DCN-06, drilled due south at -80 degrees, and ii) 183.00 g Ag eq/t (133.05 g Ag/t and 0.49 g Au/t) over 8.99m from 132.93m to 141.92m, 539.96 g Ag eq/t (222.00 g Ag/t and 0.41% Sn) over 1.42m from 324.94m to 326.36m and 220.81 g Ag eq/t (9.54 g Ag/t, 0.13 g Au/t, 0.27% Cu and 0.25 % Sn) over 7.50m from 555.94m to 563.44m in DCN-07, drilled due west at -60 degrees.

At the Porco Breccia Pipe target, surface drill holes DPC-02 and DPC-03 from the radial drill platform at PBP were drilled south-southwest at -40 degrees and southeast at -60 degrees, respectively. Hole DPC-02 intersected a 3.02m wide zone from 754.83m to 757.85m that graded 409.55 g Ag eq/t (57.92 g Ag/t, 0.22 g Au/t, 0.48% Cu and 0.44 %Sn) which is approximately 340 m below and likely the same mineralized structure as in the Porco adit, which returned comparable high-grade results as previously reported in the Company's press release dated November 17, 2021. Hole DPC-03 returned 13 reportable intersections including 334.98 g Ag eq/t (46.13 g Ag/t, 4.75% Zn and 1.43% Pb) over 11.98m from 296.05 to 308.03m. This intersection may reflect higher level mineralization associated with the recently identified secondary caldera in the southeast part of the property as described in the Company's press release dated January 18, 2022. Previously reported drill hole DPC-01 had the best results where it clipped the edge of the inverse magnetic susceptibility model while the other five radial drill holes at Porco were too shallow to intersect the model. As a result, deeper drill holes, in both the Porco and Mina 2 areas, are planned to test for the potential porphyry source at depth.

On February 23, 2022, the Company announced further drill results from six (6) additional drill holes. Underground hole METSBUG-02, collared in the Santa Barbara adit and drilled at an azimuth of 40 degrees at -10 degrees dip, intersected significant mineralization over the full length of the hole, including: 172.43 g Ag eq/t (40.16 g Ag/t, 0.51% Zn, 0.41% Pb and 0.13% Sn) over 303.05m from 0.00 to 303.05 m including higher-grade sections of 507.64 g Ag eq/t (119.36 g Ag/t, 0.14 g Au/t, 0.57 %Pb and 0.52 %Sn) over 49.55m from 0.0 to 49.55m and 196.67 g Ag eq/t (66.93 g Ag/t, 1.03% Zn, 0.67% Pb and 0.08% Sn) over 77.77m from 180.95m to 258.72m. This hole was designed to intersect midway across the intersection in Hole DHK-18 which returned 129.65 g Ag eq/t over 300.75m (as reported in the Company's press release dated July 28, 2021); grading 172.18 g Ag eq/t with updated metal prices, in the mineralized envelope to the east of the SBBP.

Significant results have also been returned from the five (5) initial sectional drill holes testing the NW Extension of the Santa Barbara mineralized trend. This area is marked by a prominent magnetic anomaly and is underlain by several dacitic domes, possibly related to a secondary caldera. An additional 11 holes totaling 7,859m have been completed to provide coverage on 100m spaced sections over much of the NW Extension target area. Assay results on these holes are pending. Highlights from the five (5) drill holes include:

- Hole DSB-20, which is in approximately the centre of the NW Extension target area, intersected 22 reportable intersections with a best result of 129.42 g Ag eq/t (21.79 g Ag/t, 0.27% Zn, 0.36% Pb and 0.12% Sn) over 73.65m from 247.56m to 321.21m including a higher-grade section of 204.03 g Ag eq/t (27.54 g Ag/t, 0.40% Zn, 0.55% Pb and 0.21% Sn) over 28.57m from 267.08m to 295.65m.
- Hole DSB-21, on the northwesternmost section, intersected 14 reportable intersections including a high-grade Cu zone grading 152.04 g Ag eq/t (9.48 g Ag/t and 1.02% Cu) over 25.27m from 58.85m to 84.12m and 114.77 g Ag eq/t (40.85 g Ag/t, 0.09 g Au/t, 0.69% Zn and 0.18% Pb) over 16.28m from 163.98m to 180.28m.

- Hole DSB-15, 100m southeast of Hole DSB-21, intersected 12 reportable intersections including 112.43 g Ag eq/t (9.98 g Ag/t, 0.10 g Au/t, 0.21% Zn, 0.34% Pb, 0.09% Sn and 0.12% Cd) over 10.53m from 293.70m to 304.23m and 186.75 g Ag eq/t (14.67 g Ag/t, 0.13 g Au/t, 0.27% Zn, 0.17% Cu and 0.19% Sn) over 19.65m from 710.97m to 730.62m.
- Hole DSB-12, collared 200m southeast of hole DSB-15 and 100m northwest of hole DSB-20, intersected 20 reportable mineralized intersections of which nine ranged from 10.41m to 24.07m long. Best results were 130.28 g Ag eq/t (92.32 g Ag/t, 0.06% Cu) over 10.41m from 332.64 to 311.90, 129.54 g Ag eq/t (10.19 g Ag/t, 0.22 % Zn, 0.15% Cu, 0.13% Sn) over 18.04m from 487.76m to 505.80m, 116.73 g Ag eq/t (10.18 g Ag/t, 0.12% Cu, 0.10 % Sn and 0.13% Bi) over 24.07m from 594.44m to 618.51m and 164.01 g Ag eq/t (7.80 g Ag/t, 0.11 g Au/t, 0.39% Zn, 0.21% Cu, 0.11% Bi) over 21.05m from 753.50m to 771.49m.
- Hole DSB-13, drilled on the same section but shallower than hole DSB-12, intersected 15 reportable mineralized intersections of which the best results were 48.53 g Ag eq/t (5.66 g Ag/t and 0.29% Zn) over 37.58m from 161.71m to 199.29m, 171.55 g Ag eq/t over 9.01m (21.45 g Ag/t, 0.54 g Au/t, 0.38% Zn, 0.14% Sn) from 221.66m to 230.67m, 51.89 g Ag eq/t (3.48 g Ag/t and 0.24% Zn) over 39.13m from 320.57m to 361.18m and 71.71 g Ag eq/t over 8.93m (7.07 g Ag/t, 0.11% Cu and 0.06% Sn) from 601.95m to 610.88m.

On March 1, 2022 Eloro announced that underground hole DSBU-03, collared in the Santa Barbara adit and drilled at an azimuth of 270 degrees at -50 degrees dip, intersected significant mineralization including substantial tin suggesting proximity to a major intrusive source: Highlights were as follows:

- 171.57 g Ag eq/t (12.04 g Ag/t, 0.29% Zn, 0.22% Pb and 0.22% Sn) over 373.40m from 0.00m to 373.40m Including higher-grade sections of 401.81 g Ag eq/t (31.46 g Ag/t, 0.19 %Pb and 0.61 %Sn) over 28.58m from 192.72m to 221.30m and 261.83 g Ag eq/t (4.91 g Ag/t and 0.43% Sn) over 95.16m from 272.27m to 367.41m.
- The first higher-grade interval above includes the highest single Sn grade sample yet encountered at Iska Iska at 4.1% Sn over 1.47m.
- Deeper in this hole, an additional major intersection of 197.61 g Ag /t (1.79 g Ag/t and 0.28% Sn) over 60.50m was encountered from 418.80m to 479.30m.
- This drill hole intersected the northern tip of an extensive 3D inverse magnetic susceptibility anomaly that extends from the Santa Barbara area southeastwards beneath the Porco. The southern part of this anomaly in the Porco area may reflect a deeper porphyry Sn intrusion and will be drill tested shortly.

The Company also announced that in order to more aggressively drill this major new extension of the Santa Barbara deposit, a third surface diamond drill will be brought onto site bringing the total operating drills to four (3 surface and 1 underground).

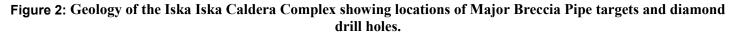
Currently three diamond drill rigs are active at lska lska, two surface rigs and one underground drill with the fourth drill expected to be added by mid-March 2022. Drilling is continuing to complete the 51,000m planned drill program with the aim of outlining an initial NI 43-101 compliant mineral resource in Q2 2022. The target zone at the SBBP and the surrounding mineralized envelope is 1400m along strike, 500m wide and extends to a depth of 600m. Geological mapping and diamond drilling suggest that the potential strike length of the entire system may be as much as 4km, the width up to 2km, with a depth extent of 1km or more.

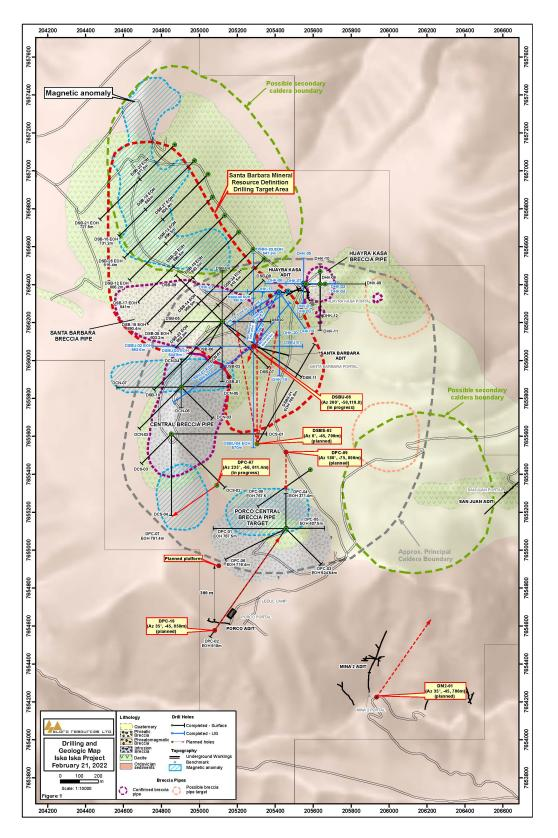
Since the start of drilling on the Iska Iska project on September 13, 2020, the Company has, to March 1, 2022, completed 45,779 metres of diamond drilling in 81 holes including 3 in progress. The breakdown of drilling completed by target area is as follows:

Target Area	Date Commenced	Date Completed	No. of Holes	Total Metres
Huayra Kasa Breccia Pipe and area	September 13, 2020	November 11, 2020	13	2,895
Santa Barbara Breccia Pipe and Mineralized Envelope	November 13, 2021	In Progress*	33	17,373
Santa Barbara Northwest				
	August 6, 2021	February 10, 2022	16	12,929
Central Breccia Pipe	March 1, 2021	August 8, 2021	11	7,473
Porco Breccia Pipe target	April 16, 2021	In Progress	8	5,109
Huayra Kasa/Other targets	Not started	-		
Pache	Not started			
			81	45,779

*The 6,000-metre drilling originally budgeted for Santa Barbara was completed on May 6, 2021.

Definition drilling is continuing in the Santa Barbara Target area as shown in Figure 2. A series of SW-NE sections at approximately 100m intervals have been completed with holes drilled on each section at -40 degrees and -65 degrees to provide coverage over the full target strike length of 1,400m. Underground drilling is continuing in the Santa Barbara adit to evaluate the resource potential in the mineralized envelope to the south, west and east of the Santa Barbara Breccia Pipe. Exploration drilling is also in progress on major magnetic targets in the Central-Porco target area.





Grant of option for a 25% interest in La Victoria

Burgundy Diamond Mines Limited ("BDM") owns an 18% interest in La Victoria and had an option to increase its interest to 25% ("Option"). In August 2021, BDM decided to maintain its interest at 18% and not to increase its interest to 25%, upon which, the Option expired and a joint venture, with the Company as operator, was formed to continue to explore and develop La Victoria.

If the Company or BDM does not fund its proportionate share of expenditures, its respective interest will be diluted and when its interest is diluted to less than 10%, the party's interest shall be reduced to a 2% net smelter royalty on all production. The other party will have the option to reduce the royalty from 2% to 1% by making a payment of \$3,000,000.

If either the Company or BDM acquires an interest in any property within 5 kilometres of La Victoria, the acquirer must offer the other party the opportunity to participate in the acquisition up to its participating interest.

In the event the Company or BDM proposes to sell any interest in La Victoria to a third party, the other party has a right of first refusal to match the terms and conditions of the proposed sale. In the event that the Company proposes to sell a majority of its interest in La Victoria to a third party, the Company must first consult with BDM about the identity of the third party and the proposed terms of sale and if the Company proceeds with the sale, BDM will be obliged to sell its interest to the third party on a pro rata basis in accordance with the terms of the sale to the third party.

Exploration at La Victoria

La Victoria is a gold-silver property covering 8,933 hectares, consisting of 9 concessions covering 3,533 hectares (Ccori Orcco 1, Roberto N°1, Rufina, Rufina N° 2, San Felipe 1, San Felipe 2, San Markito, Santa Ana 1 and Victoria-APB) and 7 claims covering 5,400 hectares (Romina 01, 02, 03, 04, 05, 06 and 07) in the Huandoval District, Pallasca Province, Ancash Department, in the North-Central Mineral Belt of Peru.

A National Instrument 43-101 Technical Report ("Technical Report") on La Victoria was filed on September 7, 2016, authored by Luc Pigeon, M.Sc., P.Geo. The Technical Report was filed as one of the terms precedent to the acquisition of La Victoria and is available under the Company's profile on SEDAR (www.sedar.com).

As outlined in the Technical report, four principal mineralized zones are identified at La Victoria: San Markito, Rufina, Victoria and Victoria South. The Rufina and San Markito zones were the most advanced targets and were recommended for drilling whereas the Victoria and Victoria South zones are at an early exploration stage. In general, mineralization occurs within breccias and veins that contain significant gold and silver concentrations and trace element characteristics that are compatible with epithermal deposits especially the low sulphidation type.

La Victoria is located within a prolific epithermal gold deposit belt that extends from Cajamarca to Ancash and includes such gold deposits as Yanacocha, Lagunas Norte and La Arena. The La Arena mine is located 50km northwest of the property.

Work completed to date continues to confirm the presence of a major epithermal system with multiple stages of mineralization in the San Markito-Victoria area in the northern part of the La Victoria property. The intensity of alteration and the wide range of styles of mineralization is very encouraging.

As part of a continuing review of the surface geology of the La Victoria property and environs, a large tract of land bordering the Rufina 2 Concession to the south was seen to host geology similar to what is seen on the Ccori Orcco Concession, and mining rights were available to acquire by staking. This property acquisition makes the Company one of the largest holders of mining rights in the northern Ancash Department section of the North-Central Peru Mineralized Belt.

On June 6, 2018, the Company announced that, together with BDM, they were proceeding with a drilling program to test the Rufina and San Markito target areas. On August 13, 2018, the Company further announced it had completed three diamond drill holes totalling 1,242m testing the Rufina East target area. A complete summary of the drilling results was provided in the August 13, 2018 news release, available under the Company's profile on SEDAR and on its website.

The drilling by the Company at Rufina was the first diamond drilling ever carried out on the property. The first and second phases which comprised twelve drill holes totaling 4,281m (see press releases January 16, 2018 and June 6, 2018), were designed to provide complete sections across up to 500m strike length of the target zone to test the major NW and NE-SW striking mineralized structures identified in the surface geological mapping. All the reconnaissance drill holes intersected extensive zones of mineralization and alteration, including more than sixty anomalous gold intervals distributed in about 40 mineralized structures. Many of these structures correlated with zones mapped on surface. Gold mineralization and alteration at Rufina occurs over 600 m in width, over 700 m in vertical extent and about 600 m along strike.

Further Exploration

Results at Rufina provide indications of a large-scale epithermal gold mineralized system at La Victoria, however further drilling needs to focus on the likely overall major core area which is believed to be San Markito. San Markito is the best target zone identified thus far on the property, where gold and silver mineralization are found in an extensive symmetric alteration zone within both the favourable Chimú Formation sediments and dioritic intrusives. This target will be the focus of further drilling at La Victoria going forward.

Further to the drilling program conducted at La Victoria in the summer of 2018, the Company continued its efforts to obtain required permitting in order to drill the San Markito target. On May 27, 2019, the Company provided an update on the ongoing process to obtain all of the necessary permits, including the local approval of the community of Pallasca, Pallasca District, Ancash Department, Peru, and the entering into of a local land rental contract. A further update was announced on December 19, 2019, whereby it was announced that community elections in Pallasca were completed and a new President of the community was elected. The Company worked with the new community council in order to obtain the required permitting and a land rental agreement.

On July 24 2021, an extraordinary community assembly took place, where a majority of community members voted in favour of the Company's land use proposal. Apart from the land rental payment, the Company also agreed to help the community avail itself to government infrastructure funds to enhance the community's agricultural practices and access to water.

With the land rental agreement in place, the Company obtained the required drill permitting from the Peruvian Ministry of Energy and Mines. Geades Consulting S.A.C was retained for this purpose.

Geological operations recommenced in September, 2021, under the supervision of Chief Geologist (Peru), Marcelo Alvarez, who led the Company's 2017-2018 exploration activities at La Victoria. Mr. Alvarez brings 30 years of exploration experience in South American epithermal, mesothermal and porphyry deposit types. He also has extensive knowledge in the modeling and evaluation of mineral resources. A total of 284.70 m in two holes including one redrilled hole were completed in November 2021.

For additional technical information on the La Victoria Project, the reader is referred to the NI 43-101 Technical Report on the La Victoria Au-Ag Property, Ancash, Peru filed under Eloro's profile on SEDAR (www.sedar.com).

Further exploration programs at La Victoria are contingent upon the Company allocating the required working capital to dedicate to this project.

Risks and Uncertainties

Mineral exploration and development

The Company is exposed to the inherent risks associated with mineral exploration and development, including the uncertainty of mineral resources and their development into mineable reserves; the uncertainty as to potential project delays from circumstances beyond the Company's control; and the timing of production; as well as title risks, risks associated with joint venture agreements and the possible failure to obtain exploration permits and mining licenses.

Commodity price risk

The Company is exposed to commodity price risk. A significant decline in precious and base metal commodity prices may affect the Company's ability to obtain capital for the exploration and development of its mineral resource properties.

Results of Operations

	3 months ended December 31,			onths ended ecember 31,
	2021	2020	2021	2020
	\$	\$	\$	\$
Expenses				
Professional fees	116,047	20,205	265,849	36,323
Consulting fees	81,000	54,000	243,000	162,000
Financing bonus	-	-	-	30,000
Stock-based compensation	-	-	-	356,000
Investor relations and marketing	280,082	83,180	609,872	278,306
General and office	57,921	21,650	228,701	87,436
Travel	84,189	-	95,897	26,484
Depreciation	10,658	10,659	31,976	31,977
Interest	62	835	800	2,877
Financing fee	-	-	-	30,000
Foreign exchange loss (gain)	13,802	31,533	(20,861)	49,086
Gain on sale of marketable securities	-	-	-	(5,805)
Unrealized loss (gain) on marketable securities	8,100	1,300	15,850	(19,800)
Impairment of exploration and evaluation	5,928	-	5,928	528
Refundable tax credit notices of assessment	15,000	4,000	45,000	4,000
Other	(41,968)	(1,132)	(70,292)	(1,132)
	630,821	226,230	1,451,720	1,068,279
Loss	(630,821)	(226,230)	(1,451,720)	(1,068,279)

9 months ended December 31

The Company recorded a loss of \$1,451,720 compared to a loss of \$1,068,279 in the comparative period of the previous year. The loss reflects the following factors:

- a) an increase in professional fees to \$265,849 (2020 \$36,323) which reflects an increase in legal fees.
- b) a decrease in stock-based compensation to \$Nil (2020 \$356,000) as no stock options were granted in the current period.
- c) an increase in investor relations to \$609,872 (2020 \$278,306) which reflects efforts to increase public awareness of the Company and Iska Iska.
- d) an increase in general and office to \$228,701 (2020 \$87,436) which reflects an increase in activity.

3 months ended December 31

The Company recorded a loss of \$630,821 which is comparable to a loss of \$226,230 in the comparative period of the previous year. The loss reflects the following factors:

- a) an increase in professional fees to \$116,047 (2020 \$20,205) which reflects an increase in legal fees.
- b) an increase in investor relations to \$280,082 (2020 \$83,180) which reflects efforts to increase public awareness of the Company and Iska Iska.

Summary of Qua	rterly Results Q4 2020 \$	Q1 2021 \$	Q2 2021 \$	Q3 2021 \$	Q4 2021 \$	Q1 2022 \$	Q2 2022 \$	Q2 2022 \$
Revenue Loss	_	_	_	_	_	_	_	-
- Total	710,404 (note 1)	548,518 (note 2)	293,531	226,230	3,596,439 (note 3)	528,049	292,850	630,821
- Per share	<u>0.02</u>	0.0Í	0.01	_	0.07	0.01	_	0.01

Note 1: Loss for Q4 2020 includes stock-based compensation of \$501,000.

Note 2: Loss for Q1 2021 includes stock-based compensation of \$356,000.

Note 3: Loss for Q4 2021 includes stock-based compensation of \$3,041,000.

Liquidity and Capital Resources

As the Company is in the exploration stage and does not generate revenue, the Company has financed its operations with the proceeds of equity financings. The Company is dependent upon the Company's ability to secure equity financings to meet its existing obligations and to fund its working capital requirements and the acquisition, exploration and development of mineral resource properties.

Estimated working capital requirements for 2022	\$
Corporate and general	1,600,000
Accounts payable and accrued liabilities at March 31, 2021	1,065,000
	2.665.000

At December 31, 2021, the Company had cash and cash equivalents of \$13,079,368 which will be sufficient to cover the remaining estimated working capital requirements for 2022. Thereafter, the Company expects that additional financing will be required to fund its operations and the acquisition, exploration and development of its mineral resource properties. Management is of the opinion that sufficient working capital will be obtained from equity financings and the exercise of warrants to meet the Company's liabilities and commitments as they become due.

At March 1, 2022, there are outstanding stock options and warrants (see *Stock options* and *Warrants* on pages 15 and 16). Based on closing market price for the Company's common shares of \$3.82 on February 28, 2022, in-the-money stock options and warrants, if exercised, would provide the Company with proceeds of \$1,197,000 and \$5,571,466, respectively.

Transactions with Related Parties

	Exploration and evaluation \$	Consulting fees \$	Investor relations and marketing \$
Gambier Holdings Corp., a company			
controlled by Thomas G. Larsen, for his services as Chief Executive Officer Pearson Geological Limited, a company	-	108,000	-
controlled by William Pearson, for his			
services as Executive Vice President, Exploration	90.000	_	_
Narlborough Management Limited, a			
company controlled by Miles Nagamatsu, for his services as Chief Financial Officer	_	67,500	_
J. Estepa Consulting Inc., a company		- ,	
controlled by Jorge Estepa, for his services as Vice President, Corporate			
Secretary	-	67,500	-
Christopher Holden, for his services as Vice President, Corporate Development	_	_	72,000

Financial instruments and risk management

The Company's activities expose it to a variety of financial risks that arise as a result of its exploration, development, production and financing activities, including credit risk, liquidity risk and market risk.

This note presents information about the Company's exposure to each of the above risks, the Company's objectives, policies and processes for measuring and managing risk, and the Company's management of capital. Further quantitative disclosures are included throughout the consolidated financial statements.

The Board of Directors oversees management's establishment and execution of the Company's risk management framework. Management has implemented and monitors compliance with risk management policies. The Company's risk management policies are established to identify and analyze the risks faced by the Company, to set appropriate risk limits and controls, and to monitor risks and adherence to market conditions and the Company's activities.

Credit risk

Credit risk is the risk of financial loss to the Company if a counterparty to a financial instrument fails to meet its contractual obligations. Credit risk arises principally from the Company's cash balances. The maximum exposure to credit risk is equal to the balance of cash.

The Company's limits its exposure to credit risk on its cash by holding its cash in deposits with Canadian chartered banks.

Liquidity risk

Liquidity risk is the risk that the Company will encounter difficulty in meeting its financial liabilities that are settled in cash or other financial assets. The Company's approach to managing liquidity risk is to ensure, as far as possible, that it will have sufficient liquidity to meet its liabilities as they come due. The amounts for accounts payable and accrued liabilities are subject to normal trade terms.

The Company has no revenues and relies on financing primarily through the issuance of equity to finance its on-going and planned exploration activities and to cover administrative costs.

Market risk

Market risk is the risk that changes in market prices, such as equity prices, foreign exchange rates, and interest rates will affect the Company's income or the value of its financial instruments.

Equity price risk

The Company is exposed to equity price risk with respect to marketable securities. The Company's approach to managing equity price risk is to optimize the return from its marketable securities within acceptable parameters for equity price risk. The Company estimates that if the fair value of its marketable securities as at December 31, 2021 had changed by 10%, with all other variables held constant, the unrealized gain (loss) would have decreased or increased by \$2,415.

Foreign currency risk

The Company is exposed to foreign currency risk with respect to exploration and development expenditures in US dollars. The Company retains substantially all of its cash with its parent in Canadian dollars until US dollars are required by its foreign subsidiaries.

Expenses are incurred in Canadian dollars and US dollars. The Company is subject to gains and losses due to fluctuations in these currencies.

Interest rate risk

The Company's exposure to interest rate risk is limited due to the short-term nature of its financial instruments and the Company has no interest-bearing debt.

Capital management

Capital of the Company consists of share capital, warrants, contributed surplus, foreign currency reserve and deficit. The Company's objective when managing capital is to safeguard the Company's ability to continue as a going concern so that it can acquire, explore and develop mineral resource properties for the benefit of its shareholders. The Company manages its capital structure and makes adjustments based on the funds available to the Company in light of changes in economic conditions. The Board of Directors has not established quantitative return on capital criteria for management, but rather relies on the expertise of the Company's management to sustain the future development of the Company. In order to facilitate the management of its capital requirements, the Company prepares annual expenditure budgets that consider various factors, including successful capital deployment and general industry conditions. Management reviews its capital management approach on an ongoing basis and believes that this approach, given the relative size of the Company, is reasonable.

The Company's principal source of capital is from the issue of common shares. In order to achieve its objectives, the Company intends to raise additional funds as required.

The Company is not subject to externally imposed capital requirements and there were no changes to the Company's approach to capital management during the year.

Material assumptions and risk factors for forward-looking statements.

The following table outlines certain forward-looking statements contained in this MD&A and provides material assumptions used to develop such forward-looking statements and material risk factors that could cause actual results to differ materially from the forward-looking statements.

Page 13	Forward-looking statement Liquidity and Capital Resources "Management is of the opinion that sufficient working capital will be obtained from equity financings to meet the Company's liabilities and commitments as they become due."	Assumption Equity financings will be obtained.	Risk factors The Company is unable to obtain future financing to meet liabilities and commitments as they become due.
13	Based on closing market price for the Company's common shares of \$3.82 on February 28, 2022, in-the- money stock options and warrants, if exercised, would provide the Company with proceeds of \$1,197,000 and \$5,571,466, respectively.	Exercisable stock options and warrants remain in-the-money and stock option and warrant holders exercise exercisable stock options and warrant holders.	The common share price declines and exercisable stock options and warrants fall out-of-the-money. Stock option and warrant holders do not exercise exercisable stock options and warrant holders.

Other Information

Additional Disclosure for Venture Corporations without Significant Revenue

The following table sets forth a breakdown of material components of the general and administration costs, capitalized or expensed exploration and development costs of the Company for the years indicated.

	9 months ended D	ecember 31,
	2021	2020
	\$	\$
General and office expenses		
Premises	5,802	4,373
Office	66,295	41,081
Insurance	28,727	20,505
Health plan	30,503	_
Public company costs	97,374	21,477
	228,701	87,436

Exploration and evaluation

	March 31, 2021 \$	Acquisition cost \$	Exploration \$	Impairment \$	December 31, 2021 \$
Property					
La Victoria	5,179,631	_	869,471	_	6,049,101
Iska Iska	3,950,513	3,416,580	9,323,877	_	16,690,969
Other	_	_	5,928	(5,928)	-
	9,130,143	3,416,580	10,199,276	(5,928)	22,740,070

Shares Outstanding as at March 1, 2022

Shares

Authorized:

An unlimited number of common shares without par value.

An unlimited number of redeemable, voting, non-participating special shares without par value.

Outstanding: 63,677,882 common shares

Warrants

		Number of
Exercise price	Expiry date	warrants
\$0.50	June 9, 2022	2,378,850
\$2.00	January 5, 2023	1,321,770
\$1.55	January 5, 2023	158,771
\$5.25	March 26, 2023	3,335,000
\$3.75	March 26, 2023	397,975
		7,592,366

Stock options

The Company may grant stock options to directors, officers, employees and consultants for up to 10% of the issued and outstanding common shares. The exercise price for stock options will not be less than the market price of the common shares on the date of the grant, less any discount permissible under the rules of the TSXV. The maximum term for stock options is 5 years and stock options granted vest immediately.

Authorized:

6,367,788 stock options.

Outstanding:

Exercise price	Expiry date	Number of stock options outstanding and exercisable
* 2.27		400.000
\$0.87	November 30, 2022	100,000
\$0.70	June 12, 2023	50,000
\$0.40	February 18, 2025	1,555,000
\$0.60	June 8, 2025	755,000
\$4.45	February 1, 2026	1,030,000
		3,490,000

Restricted Share Unit Plan ("RSU Plan")

The Company adopted the RSU Plan, which was accepted by the TSXV on October 26, 2017, following the approval of the Company's shareholders on September 30, 2017. The maximum number of common shares in the capital of the Company which may be reserved for issuance under the RSU Plan at any time is 3,200,000, and in combination with all share compensation arrangements, including the Company's stock option plan, will not exceed 20% of the issued and outstanding common shares in the capital of the Company.

Authorized:

3,200,000 restricted share units.

Outstanding:

2,350,000 restricted share units.